
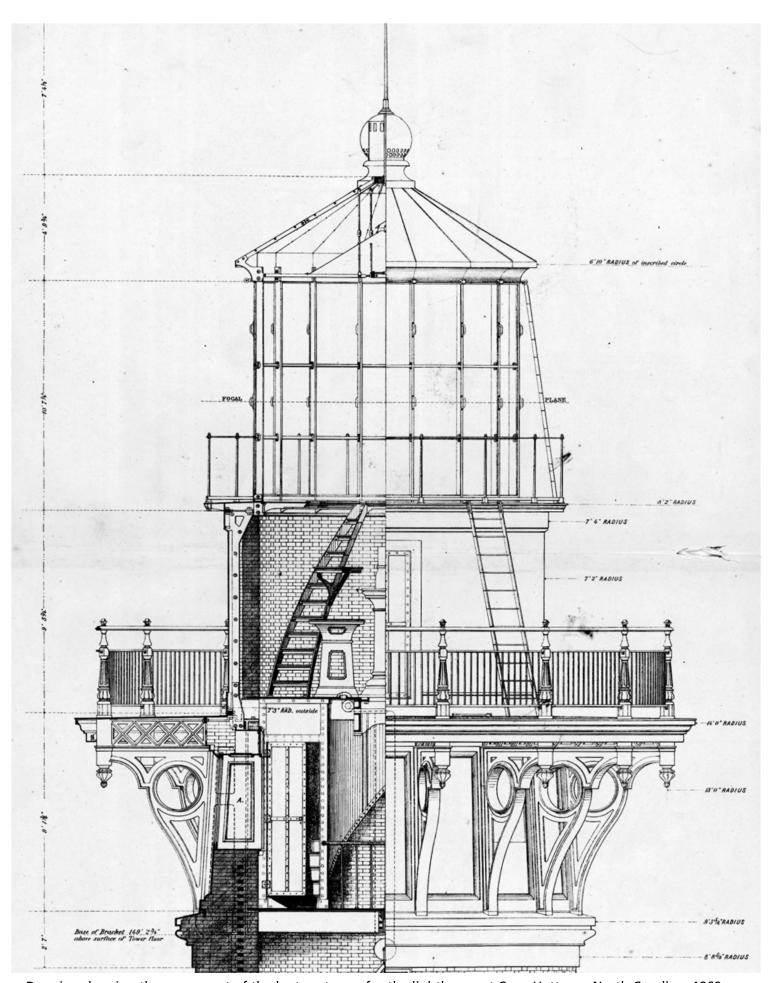
## THE NATIONAL ARCHIVES of the UNITED STATES

## COLORING BOOK of LIGHTHOUSES 2018

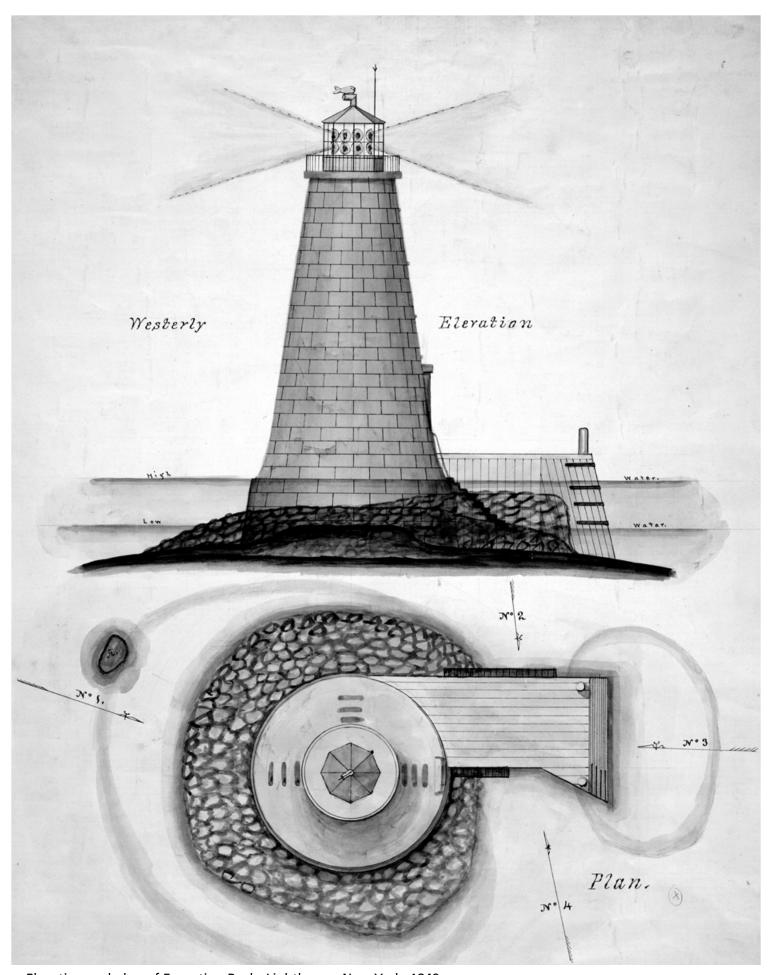
We've chosen some of our favorite lighthouse architectural drawings from our holdings for you to color. Share them with us on Twitter by using the hashtag #ColorOurCollections and tagging @usnatarchives. These lighthouses, found across the country, came from the Records of the U.S. Coast Guard (Record Group 26). You can explore more architectural and maritime images in our digital catalog (catalog.archives.gov).




Perspective drawing of the lighthouse at Cape Hinchinbrook, Alaska, 1931




Drawing showing the upper part of the lantern tower for the lighthouse at Cape Hatteras, North Carolina, 1869



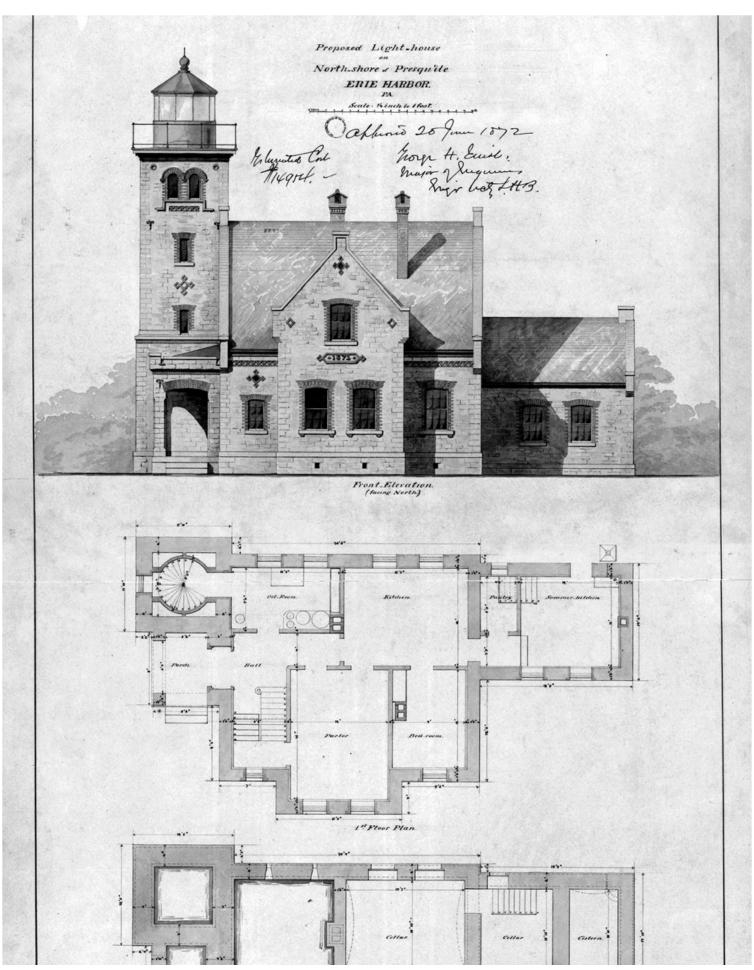
Elevation and plan of Execution Rocks Lighthouse, New York, 1849



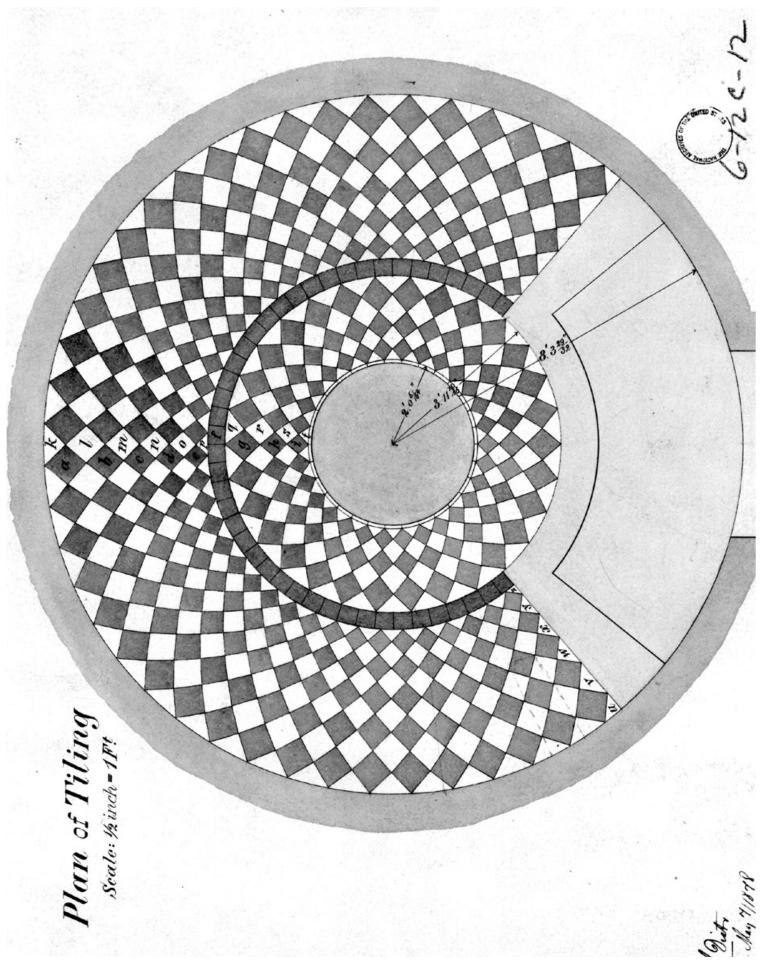
Elevation of Penfield's Lighthouse, Connecticut, 1870




Elevation, section, and plan of a first order lighthouse at Tybee Island, Georgia, 1867




Elevation drawing and plan for the Erie Harbor Lighthouse, Pennsylvania, 1872




Tiling plan for the lighthouse at Charleston, South Carolina, 1878




Elevation for Minot's Ledge Lighthouse



Drawing of the Franklin Island Lighthouse, Maine





North elevation drawing for the lighthouse at East Brother Island, California, 1872