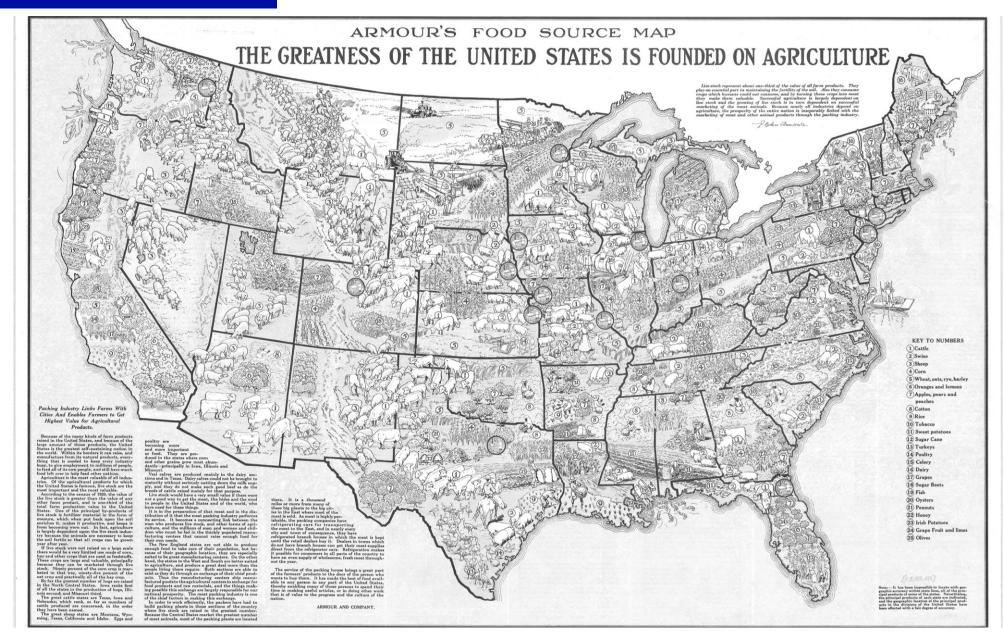
UWM Libraries American Geographical Society Library





"Armour's Food Source Map: The Greatness of the United States is Founded on Agriculture." Armour & Co., 1922. https://collections.lib.uwm.edu/digital/collection/agdm/id/1969/rec/9

For more coloring pages, visit ColorOurCollections.org

#ColorOurCollections

UWM Libraries American Geographical Society Library



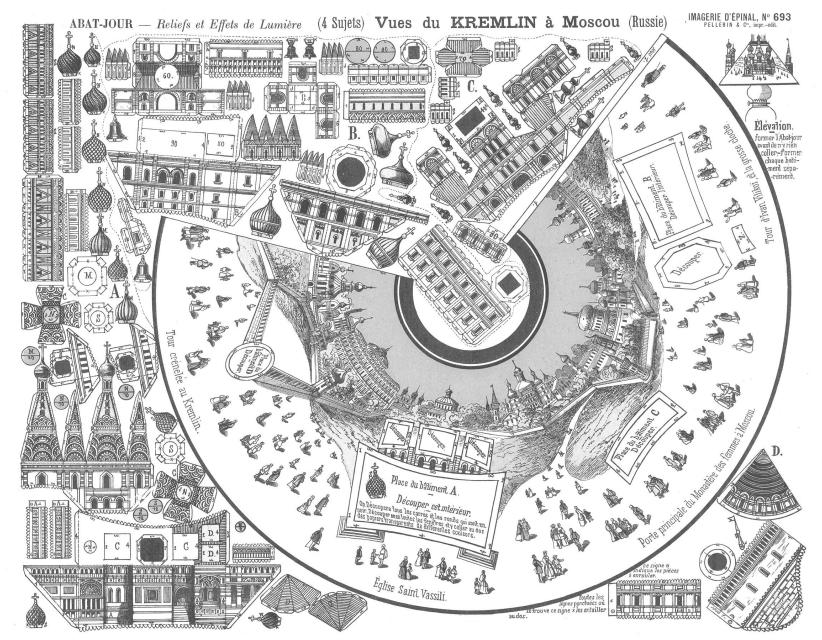
MINOS I ALAAAA P **PAR** SCYTHIA 1 1 EDONIA 24 111000 TARSUS <u>k</u> 82 24 24 A CAL ARABIAN M LEGENDARY CAR ANCIENT EGYPT DESERT RTA SABYLONI PHOENICIA CHILD'SMAP ASSYRIAN EMPIR no ISRAE A BRIE of the ANCIENT WORLD PERSIAN EMPIRE AGS Librar ANCIENT GREEC 1 ROMAN EMPIRE CIRCA (ABO ASHURBANIPA SENNACHERIB

#ColorOurCollections

Alice York, "A Child's Map of the Ancient World," John Day Co., 1926. https://collections.lib.uwm.edu/digital/collection/agdm/id/8653/rec/3

UWM Libraries American Geographical Society Library





[&]quot;Vues du Kremlin à Moscou (Russie)," Imagerie Pellerin, 1893. https://collections.lib.uwm.edu/digital/collection/agdm/id/34475/rec/1

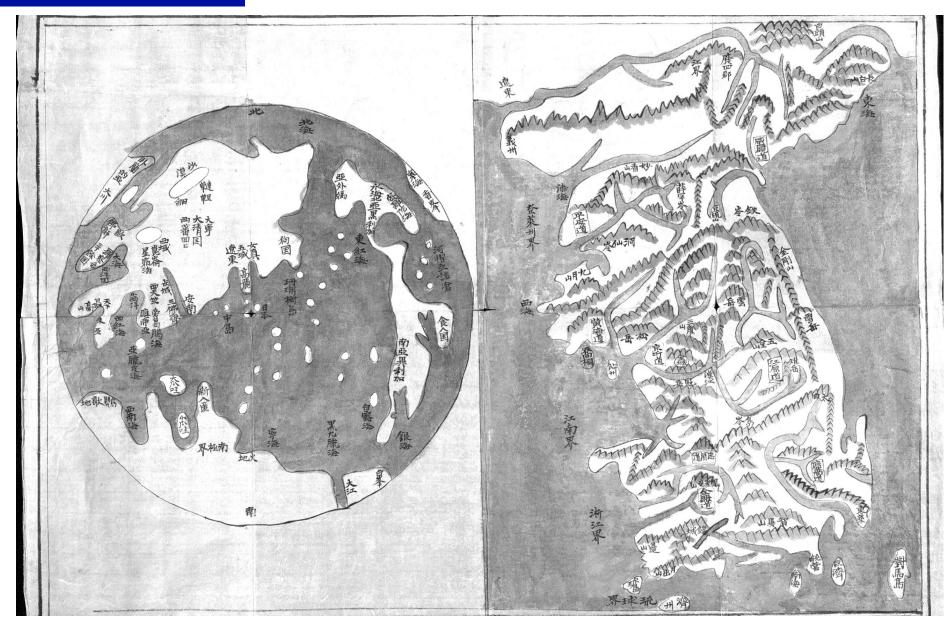
#ColorOurCollections

#ColorOurCollections

This image is from the collection of

UWM Libraries American Geographical Society Library

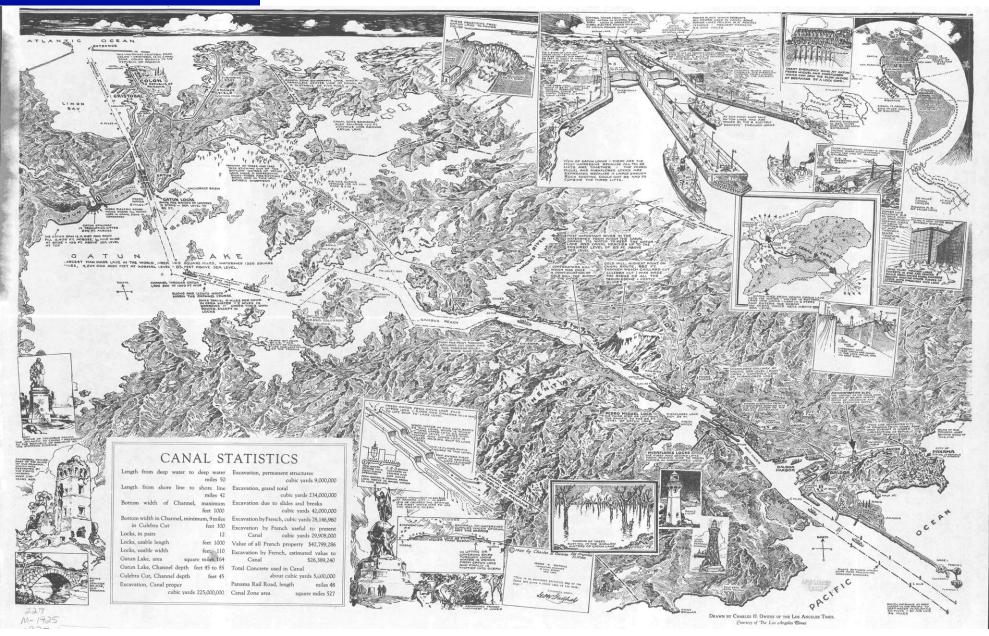




"Yeojido [Korean atlas]," Annotated by George C. Foulk, 1823-1869. https://collections.lib.uwm.edu/digital/collection/agdm/id/919/rec/16

UWM Libraries American Geographical Society Library

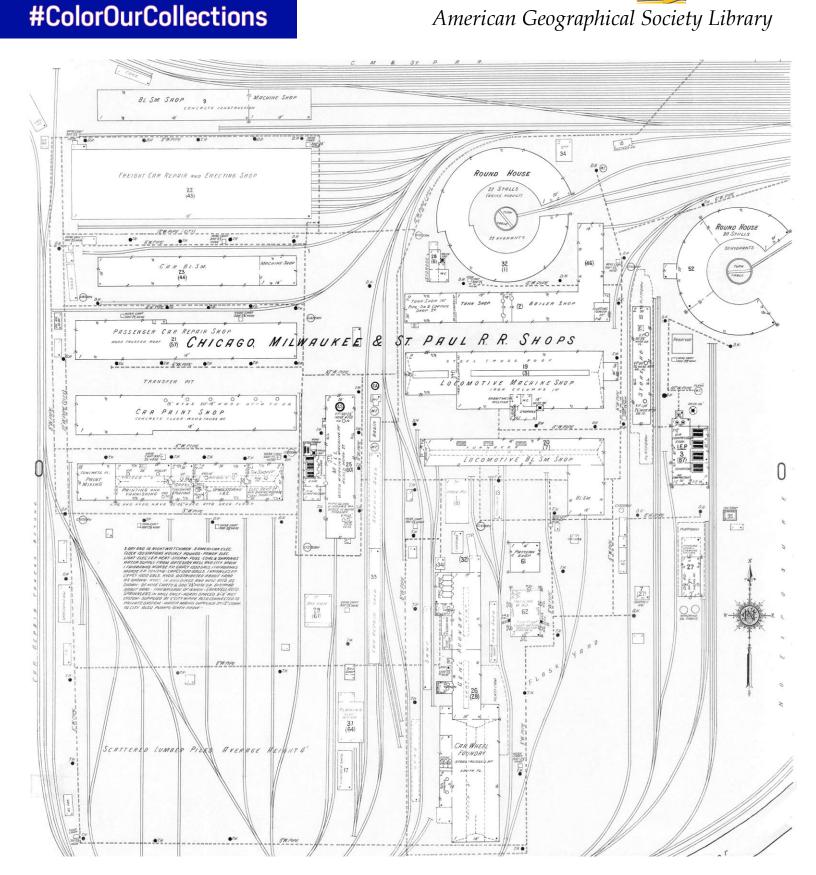




Charles H. Owens, "The Panama Canal," Los Angeles Times, 1928. https://collections.lib.uwm.edu/digital/collection/agdm/id/32853/rec/2

#ColorOurCollections

UWMILWAUKEE UWM Libraries American Geographical Society Library



Insurance Maps of Milwaukee, Wisconsin, Vol. 7, Sheet 733. Sanborn Map Company, 1910. https://cdm17272.contentdm.oclc.org/digital/collection/san/id/1161

#ColorOurCollections

UWM Libraries

American Geographical Society Library

UWMILWAUKEE




Gerhard Mercator, "Septentrionalium terrarum description," 1613. https://collections.lib.uwm.edu/digital/collection/agdm/id/24930/rec/6

#ColorOurCollections

UWM Libraries

American Geographical Society Library

UWMILWAUKEE



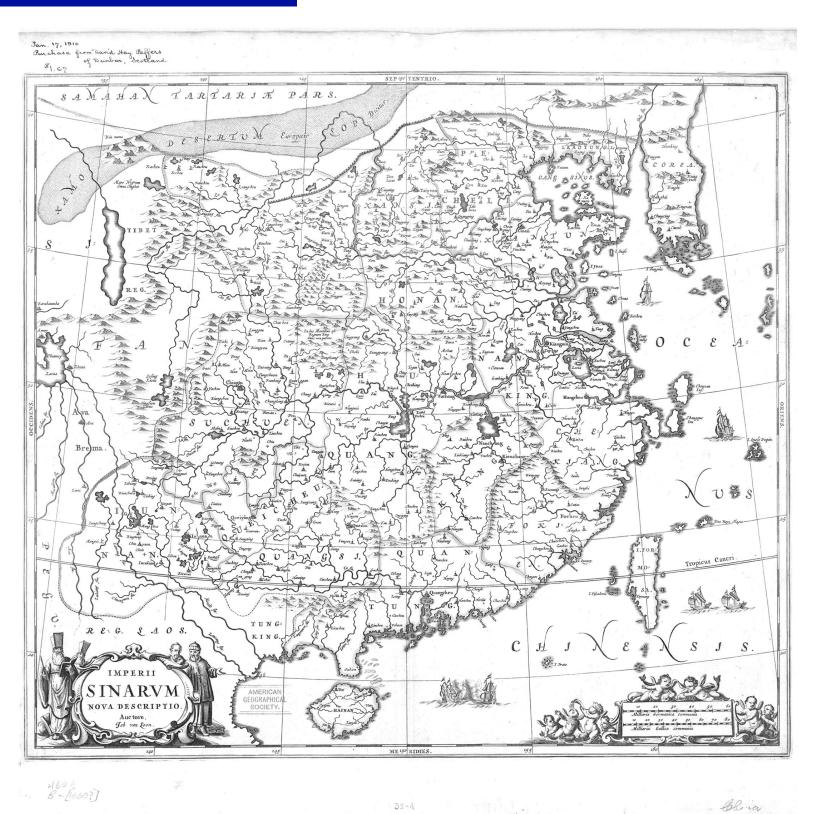
Coulton Waugh, "Cape Ann and the North Shore: a Map Displaying the Hardy Maritime Development of these Historic Parts," 1927. <u>https://collections.lib.uwm.edu/digital/collection/agdm/id/8139/rec/2</u>

#ColorOurCollections

UWM Libraries

American Geographical Society Library

UWMILWAUKEE



J. Van Loon, "Imperii Sinarum nova description," 1660. https://collections.lib.uwm.edu/digital/collection/agdm/id/1144/rec/1